

### **India Meteorological Department**

### (Ministry of Earth Sciences)

NATIONAL BULLETIN NO.: 03 (BOB/03/2023)

TIME OF ISSUE: 1400 HOURS IST DATED: 01.08.2023

FROM: INDIA METEOROLOGICAL DEPARTMENT (FAX NO. 24643965/24699216/24623220)

TO: CONTROL ROOM, NDM, MINISTRY OF HOME AFFAIRS (FAX.NO. 23093750)

**CONTROL ROOM NDMA (FAX.NO. 26701729)** 

**CABINET SECRETARIAT (FAX.NO.23012284, 23018638)** 

PS TO HON'BLE MINISTER FOR S & T AND EARTH SCIENCES (FAX NO.23316745)

SECRETARY, MOES (FAX NO. 24629777)

H.Q. (INTEGRATED DEFENCE STAFF AND CDS) (FAX NO. 23005137/23005147)

**DIRECTOR GENERAL, DOORDARSHAN (23385843)** 

**DIRECTOR GENERAL, AIR (23421105, 23421219)** 

**PIB MOES (FAX NO. 23389042)** 

UNI (FAX NO. 23355841)

D.G. NATIONAL DISASTER RESPONSE FORCE (NDRF) (FAX NO. 26105912, 2436 3260)

**DIRECTOR, PUNCTUALITY, INDIAN RAILWAYS (FAX NO. 23388503)** 

CHIEF SECRETARY, WEST BENGAL (FAX NO. 033-22144328)

CHIEF SECRETARY, ODISHA (FAX NO. 0674-2536660)

CHIEF SECRETARY, ANDHRA PRADESH (FAX NO. 0863-2441029, 08645-246600)

ADMINISTRATOR, ANDAMAN & NICOBAR ISLANDS (FAX NO. 03192- 232656)

Sub: Deep Depression over Northeast Bay of Bengal off Bangladesh coast

The Deep Depression over Northeast Bay of Bengal off Bangladesh coast moved north-northwestwards with a speed of 25 kmph during past 6 hours and lay centred at 1130 hours IST of today, the 1st August, 2023 over the same region near latitude 21.6 °N and longitude 90.7 °E, about 60 km southeast of Khepupara (Bangladesh) and 330 km east of Digha (West Bengal).

It is likely to move northwestwards and cross Bangladesh coast close to east of Khepupara by evening of today, the 1st August. Thereafter, it is very likely to move west-northwestwards across Gangetic West Bengal during subsequent 24 hours.

Forecast track and intensity are given in the following table:

Date/Time(IST)	Position	Maximum sustained surface	Category of cyclonic
	(Lat. <sup>0</sup> N/ long. <sup>0</sup> E)	wind speed (Kmph)	disturbance
01.08.23/1130	21.6/90.7	55-65 gusting to 75	Deep Depression
01.08.23/1730	22.0/90.1	55-65 gusting to 75	Deep Depression
01.08.23/2330	22.5/89.2	55-65 gusting to 75	Deep Depression
02.08.23/0530	22.9/88.2	50-60 gusting to 70	Deep Depression
02.08.23/1130	23.1/87.2	45-55 gusting to 65	Depression
02.08.23/2330	23.5/85.2	40-50 gusting to 60	Depression

## Warnings:

### (i) Rainfall warning

**Odisha**: Light to moderate rainfall at most places with isolated heavy to very heavy rainfall over Odisha and isolated extremely heavy rainfall over north Odisha on 1<sup>st</sup>, isolated heavy to very heavy rainfall on 2<sup>nd</sup> and isolated heavy rainfall on 3<sup>rd</sup> August.

**Gangetic West Bengal**: Light to moderate rainfall at most places with isolated heavy to very heavy rainfall over Gangetic West Bengal and isolated extremely heavy rainfall over coastal districts on 1<sup>st</sup> and isolated heavy to very heavy rainfall on 2<sup>nd</sup> August.

**Jharkhand**: Light to moderate rainfall at most places with isolated heavy to very heavy rainfall on 1<sup>st</sup> and 2<sup>nd</sup> August.

**Chattisgarh:** Light to moderate rainfall at most places with isolated heavy to very heavy rainfall over north Chhattisgarh during 1<sup>st</sup> and 2<sup>nd</sup> August.

**Bihar**: Light to moderate rainfall at most places with with isolated heavy to very heavy rainfall during 1<sup>st</sup> and 02<sup>nd</sup> August.

## (ii) Wind warning

Squally wind speed reaching 55-65 kmph gusting to 75 kmph is prevailing over North & adjoining Central Bay of Bengal and along & off Bangladesh-West Bengal coasts and 45-55 kmph gusting to 65 kmph is prevailing along & off North Odisha coast. It is likely to continue over these regions till morning of tomorrow, the 2<sup>nd</sup> August and decrease thereafter.

(iii) Sea Condition: Rough to very rough sea condition is prevailing over North & adjoining Central Bay of Bengal and along & off Bangladesh-West Bengal-North Odisha coasts and it is likely to continue till forenoon of 2<sup>nd</sup> August.

# (iv) Fishermen Warning

Fishermen are advised not to venture into North & adjoining Central Bay of Bengal and along & off Bangladesh-West Bengal-North Odisha coasts till forenoon of 2<sup>nd</sup> August.

## (v) Damage Expected over coastal districts of West Bengal

- Minor damage to loose / unsecured structures.
- Some breaches in Kutcha road due to flooding.
- Minor damage to Banana trees and near coastal agriculture.
- Damage to standing agriculture & horticulture crops.
- Minor damage to Kutcha embankments.

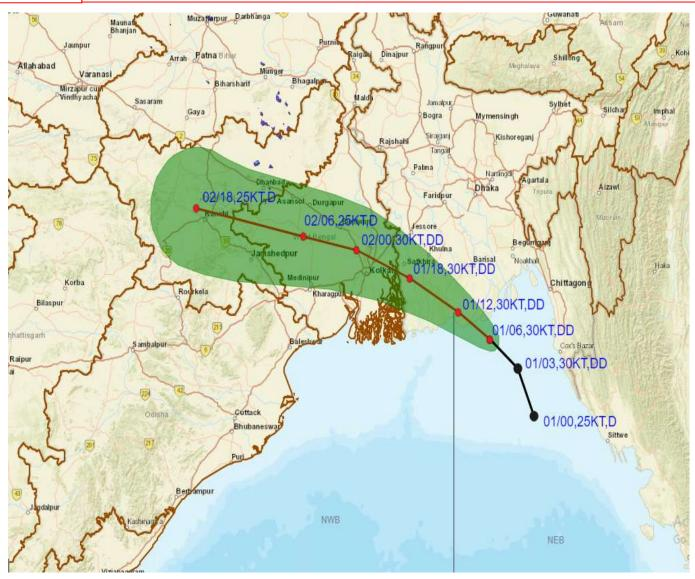
The next bulletin will be issued at 2030hrs IST of today, 1st August, 2023.

(Ananda Kumar Das) Scientist-F, RSMC, New Delhi

Copy to: CRS, Pune/ACWC Kolkata/Chennai/CWC Bhubaneswar/CWC Visakhapatnam/MO Port Blair



# OBSERVED AND FORECAST TRACK OF DEEP DEPRESSION OVER NORTHEAST BAY OF BENGAL BASED ON 0600 UTC (1130 IST) OF 01<sup>ST</sup> AUGUST 2023.



DATE/TIME IN UTC IST=UTC + 0530

L: LOW PRESSURE AREA

WML: WELL MARKED LOW PRESSURE AREA

D: DEPRESSION (17-27 KT)


DD: DEEP DEPRESSION (28-33 KT)
CS: CYCLONIC STORM (34-47 KT)

CS: CYCLONIC STORM (34.47 KT) SCS: SEVERE CYCLONIC STORM (48.63KT)

VSCS: VERY SEVERE CYCLONIC STORM (64-89 KT)

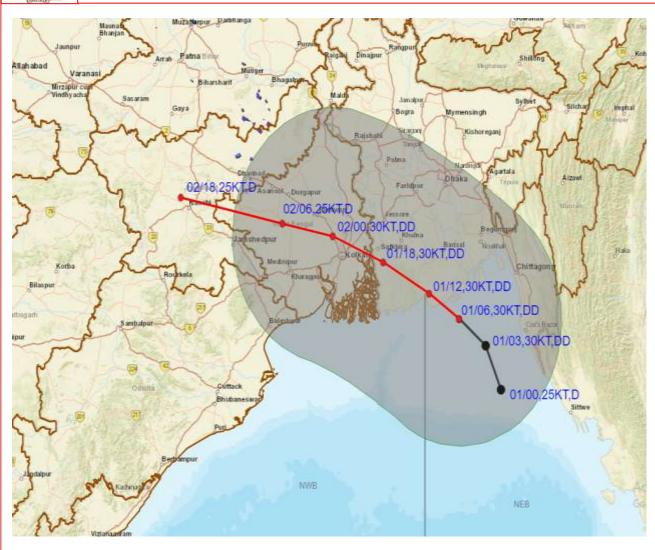
ESCS: EXTREMELY SEVERE CYCLONIC STORM (90-119 KT)

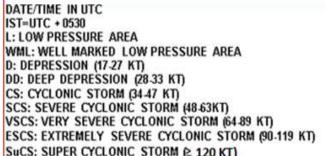
SuCS: SUPER CYCLONIC STORM € 120 KT)





OBSERVED AND FORECAST TRACK ALONGWITH QUADRANT WIND DISTRIBUTION OF DEEP DEPRESSION OVER NORTHEAST BAY OF BENGAL BASED ON 0600 UTC (1130 IST) OF 01<sup>ST</sup> AUGUST 2023.





		204 KT (2110 KMFTI)		
IMPACT OVER THE SEA				
MSW (knot/kmph)	Impact	Action		
28-33 (52-61)	Very rough seas	Total suspension of fishing operations		
34-49 (62-91)	High to very high seas	Total suspension of fishing operations		
50-63 (92-117)	Very high seas	Total suspension of fishing operations		
> 64 (>118)	Phenomenal	Total suspension of fishing operations		

LESS THAN 34 KT

OBSERVED TRACK

FORECAST TRACK

CONE OF UNCERTAINTY

28-33 KT (52-61 KMPH)

34-49 KT (62-91 KMPH)

50-63 KT (92-117 KMPH)

AREA OF MAXIMUM SUSTAINED WIND SPEED:

34-47 KT

≥ 48 KT

## **Weather Warning Graphics**

